Post-ShakeAlert® Message Summary

Earthouake:

Eurenquarter				
Advanced National Seismic System (ANSS):				
M 3.8 - 22.0 km (13.7 mi) E of Willits				
ANSS location:		39.480, -123.116		
ANSS depth:		3.0 km (1.9 mi)		
ANSS origin (Loca	l):	2022-11-06 18:01:27.8		
ANSS origin (UTC)):	2022-11-07 02:01:27.8		
ShakeAlert first N	lessage (UTC):	2022-11-07 02:01:33.5		
ShakeAlert Event	ID:	ew1667786490		
ShakeAlert Messages Issued (after origin time):				
Initial:		5.7 sec		
Peak magnitude:		8.2 sec		
Final:		12.8 sec		
ShakeAlert System Magnitude Estimates:				
Initial:		M 3.6		
Peak:		M 4.4		
Final:		M 4.0		
ShakeAlert System Location Accuracy:				
Initial	1 4 km (0 9 mi) NF			

Initial:	1.4 km (0.9 mi) NE
At peak mag.:	2.4 km (1.5 mi) NE
Final:	3.2 km (2.0 mi) SW

Wireless Emergency Alert:

Magnitude below threshold for WEA system.

WEA alerts are distributed to the MMI 4+ area if ShakeAlert Peak M>=5.0

Number of Stations Reporting:

0 within 10 km of epicenter

- 13 within 100 km of epicenter
- 13 used in final ShakeAlert Message

Nearby Ci	ities:
-----------	--------

City	Distance	Time*	MMI**
Willits	22 km (14 mi)	~1 sec	2
Ukiah	38 km (23 mi)	~5 sec	<2
Santa Rosa	121 km (75 mi)	~28 sec	<2
Sacramento	172 km (107 mi)	~43 sec	<2

Radius shaken before message release: 20 km (13 mi)

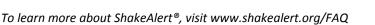
Footnotes:

* Time -- Time between message release and

- arrival of the S-wave at the location. ** MMI -- Modified Mercalli Intensity: a scale to measure
- ground shaking severity.
- *** For earthquakes deeper than ~15 km, the ShakeAlert Message may be sent before peak shaking reaches the surface.

Disclaimer:

This information is provisional and subject to revision. It is being provided to meet the need for timely best science. The information has not received final approval by the U.S. Geological Survey (USGS) and is provided on the condition that neither the USGS nor the U.S. Government shall be held liable for any damages resulting from the authorized or unauthorized use of the information.



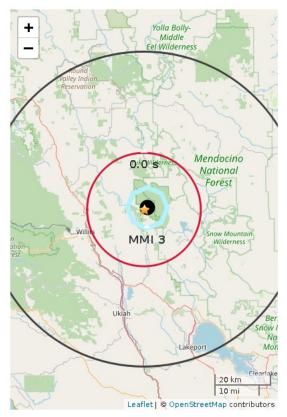


Figure 1. ShakeAlert initial earthquake location (black dot). Star is ANSS earthquake epicenter. Polygon approximates the outer range for felt ground motion. If shown, red circle is front of peak shaking when the message was released ***. Shaking takes 10 s to expand from circle to circle.

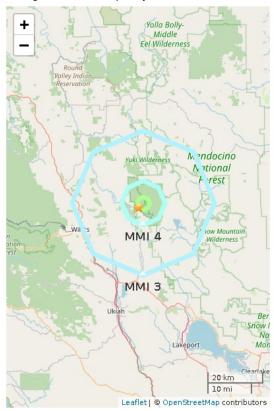


Figure 2. Polygons show shaking intensity contours for the peak magnitude estimate. Shaking of MMI 3 or less is often not felt. Star shows the ANSS earthquake epicenter.