# **Post-ShakeAlert® Message Summary**

## Earthquake:

Advanced National Seismic System (ANSS):

M 3.9 - 29.3 km (18.2 mi) SW of Avalon

ANSS location: ANSS depth: ANSS origin (Local): ANSS origin (UTC): ShakeAlert first Message (UTC): ShakeAlert Event ID:

Not available at report time 2022-04-15 16:48:47.2 ew1650041320

#### ShakeAlert Messages Issued (after origin time):

Initial: Not available Peak magnitude: Not available Not available Final: **ShakeAlert System Magnitude Estimates:** Initial M / A O

minual.	101 4.0
Peak:	M 4.0
Final:	M 3.9

### ShakeAlert System Location Accuracy:

Initial:	Not available at report time
Peak M:	Not available at report time
Final:	Not available at report time

#### Wireless Emergency Alert:

Magnitude below threshold for WEA system.

WEA alerts are distributed to the MMI 4+ area if ShakeAlert Peak M>=5.0

#### Number of Stations Reporting:

0 within 10 km of epicenter

36 within 100 km of epicenter

4 used in final ShakeAlert Message

#### **Nearby Cities:**

City	Distance	Time*	MMI**
Avalon	29 km (18 mi)	~9 sec	<2
Huntington Beach	76 km (47 mi)	~21 sec	<2
Long Beach	78 km (48 mi)	~22 sec	<2
Los Angeles	107 km (66 mi)	~30 sec	<2

#### Radius shaken before message release: Not available

#### Footnotes:

\* Time -- Time between message release and

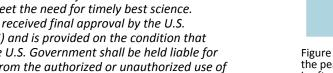
arrival of the S-wave at the location. \*\* MMI -- Modified Mercalli Intensity: a scale to measure

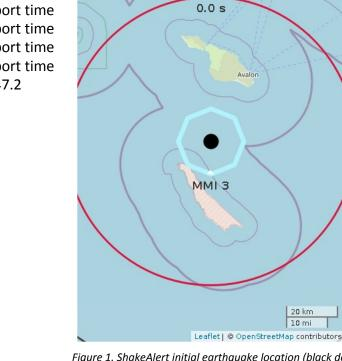
ground shaking severity.

\*\*\* For earthquakes deeper than ~15 km, the ShakeAlert Message may be sent before peak shaking reaches the surface.

#### Disclaimer:

This information is provisional and subject to revision. It is being provided to meet the need for timely best science. The information has not received final approval by the U.S. Geological Survey (USGS) and is provided on the condition that neither the USGS nor the U.S. Government shall be held liable for any damages resulting from the authorized or unauthorized use of the information.





+

*Figure 1. ShakeAlert initial earthquake location (black dot).* ANSS earthquake epicenter not available. Polygon approximates outer range for felt ground motion. If shown, red circle is front of peak shaking when the message was released \*\*\*. Shaking takes 10 s to expand from circle to circle.

Long Beach

Huntingto Beach

Newp

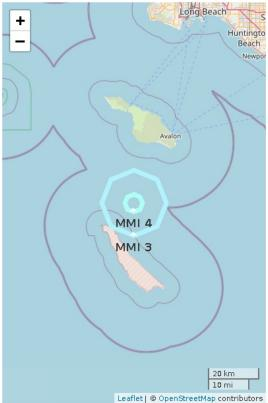


Figure 2. Polygons show shaking intensity contours for the peak magnitude estimate. Shaking of MMI 3 or less is often not felt. ANSS earthquake epicenter not available.