Post-ShakeAlert® Message Summary

Earthquake:

Advanced National Seismic System (ANSS): 17.6 km (10.9 mi) E of Cloverdale

M 3.3 - 17.6 km (10.9 mi) E of Cloverdale				
ANSS location:		38.815, -122.814		
ANSS depth:		2.1 km (1.3 mi)		
ANSS origin (Local):		2021-09-06 15:34:24.8		
ANSS origin (UTC):		2021-09-06 22:34:24.8		
ShakeAlert origin (UTC):		2021-09-06 22:34:28.5		
ShakeAlert Event	ID:	ew1630967660		
ShakeAlert Messages Issued (after origin time):				
Initial:		3.7 sec		
Peak magnitude:		6.7 sec		
Final:		7.2 sec		
ShakeAlert System Magnitude Estimates:				
Initial:		M 3.2		
Peak:		M 3.6		
Final:		M 3.6		
ShakeAlert System Location Accuracy:				
Initial:	5.6 km	(3.5 mi) NE		
At peak mag.:	1.6 km	(1.0 mi) SW		
Final:		(0.7 mi) SW		
Wireless Emergency Alert:				

WEA alerts are distributed to the MMI 4+ area if ShakeAlert Peak M>=5.0

Number of Stations Reporting:

1 within 10 km of epicenter

35 within 100 km of epicenter

6 used in final ShakeAlert Message

Nearby Cities:

City	Distance	Time*	MMI**
Cloverdale	18 km (11 mi)	~1 sec	<2
Santa Rosa	43 km (26 mi)	~8 sec	<2
Ukiah	50 km (31 mi)	~10 sec	<2
Sacramento	117 km (73 mi)	~29 sec	<2

Radius shaken before message release: 13 km (8 mi)

Footnotes:

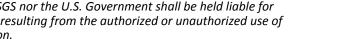
* Time -- Time between message release and arrival of the S-wave at the location.

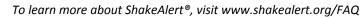
** MMI -- Modified Mercalli Intensity: a scale to measure ground shaking severity.

*** For earthquakes deeper than ~15 km, the ShakeAlert Message may be sent before peak shaking reaches the surface.

Disclaimer:

This information is provisional and subject to revision. It is being provided to meet the need for timely best science. The information has not received final approval by the U.S. Geological Survey (USGS) and is provided on the condition that neither the USGS nor the U.S. Government shall be held liable for any damages resulting from the authorized or unauthorized use of the information.





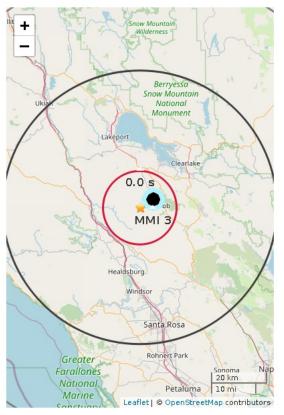


Figure 1. ShakeAlert initial earthquake location (black dot). Star is ANSS earthquake epicenter. Polygon approximates the outer range for felt ground motion. If shown, red circle is front of peak shaking when the message was released ***. Shaking takes 10 s to expand from circle to circle.



Figure 2. Polygons show shaking intensity contours for the peak magnitude estimate. Shaking of MMI 3 or less is often not felt. Star shows the ANSS earthquake epicenter.